Georgia – Current RS Activities

Sophiko Kenkebashvili

GIS&RS Consulting Center "GeoGraphic", Tbilisi, Georgia

Giorgi Ghambashidze^{1,2}

¹Scientific-Research Center of Agriculture (SRCA), Tbilisi, Georgia

²Agricultural University of Georgia, Tbilisi, Georgia







Soil Erosion Risk Modelling, Tusheti, Georgia

Project: "Integrated Erosion Control" (IEC) and "Integrated Biodiversity Management, South Caucasus" (IBiS)

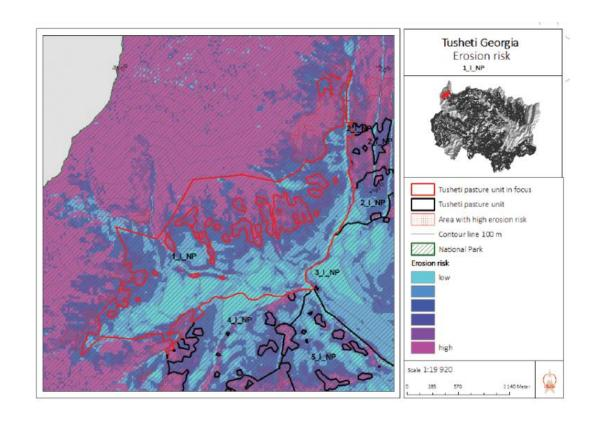
Project period: **2014-2019**

RS Data used: SENTINEL 2; CHELSA -

climate data

Funded by: German Federal Ministry of Economic Cooperation and Development (BMZ)

Implemented by: GIZ



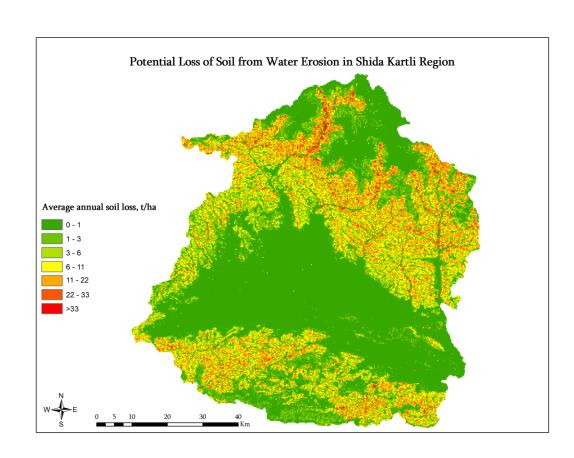
Soil water erosion modelling using RUSLE1 in Shida Kartli Region, Georgia

Project: "Soil Inventory of Georgia"

Project period: 2017- present

RS Data used: SENTINEL 2; SRTM

Funded by: Ministry of Environmental Protection and Agriculture of Georgia



Soil wind erosion modelling using WEQ in Kakheti Region, Georgia

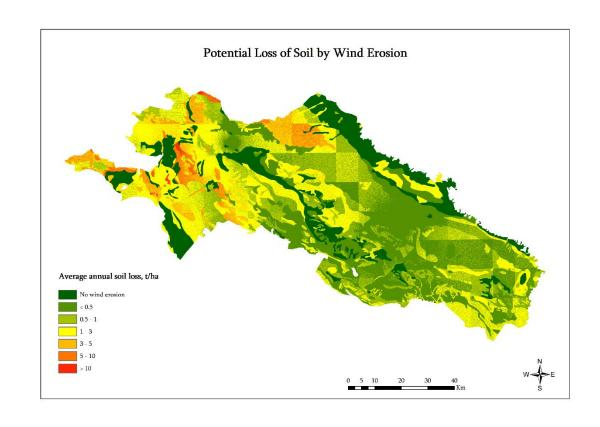
Project: "Soil Inventory of Georgia"

Project period: 2017- present

RS Data used: SENTINEL 2; SRTM;

WorldClim

Funded by: Ministry of Environmental Protection and Agriculture of Georgia



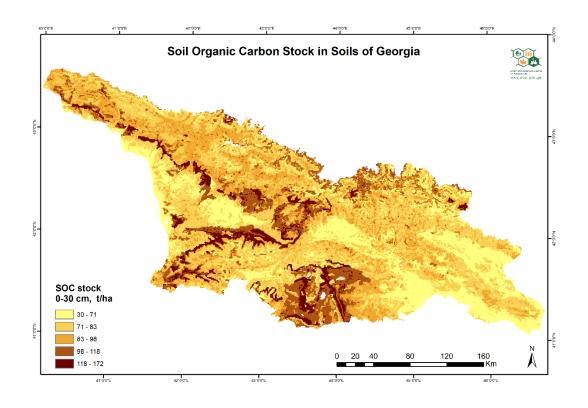
Soil Organic Carbon Stock Assessment

Project: "Soil Inventory of Georgia"

Project period: 2017- present

RS Data used: **SENTINEL 2 - Dynamic World; MODIS; SRTM; WorldClim**

Funded by: Ministry of Environmental Protection and Agriculture of Georgia



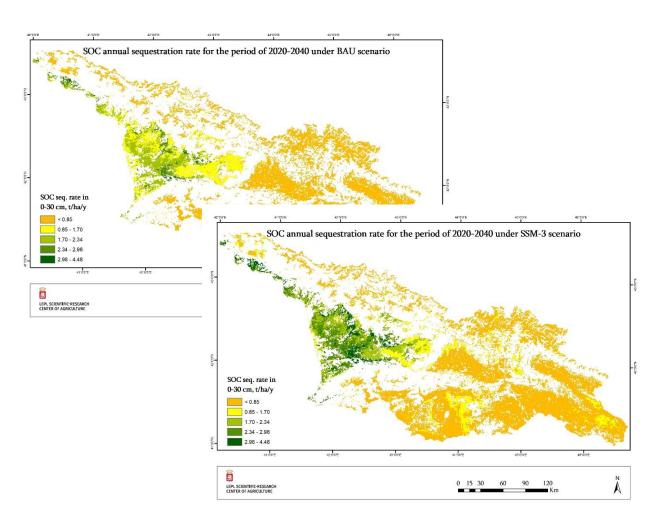
Soil Organic Carbon Sequestration potential of soils of Georgia

Project: "Soil Inventory of Georgia"

Project period: 2017- present

RS Data used: **SENTINEL 2 - ESA; MODIS; SRTM; WorldClim**

Funded by: Ministry of Environmental Protection and Agriculture of Georgia



Thank you for your attention!

Contact

Sophiko Kenkebashvili



sophiko.kenkebashvili@gmail.com

Giorgi Ghambashidze

 $\underline{giorgi.ghambashidze@srca.gov.ge}$



