



Overview

- Funded under Horizon Europe (cluster 5 climate)
- Plus Swiss and British governments
- Social Sciences for Land Use Strategies
- 7 million Euro over 4 years
- 23 partners (11 practice partners)
- Launched June 1st, this year (3 weeks ago)

Today:

- The research design
- Embedding land use modeling within decision making change



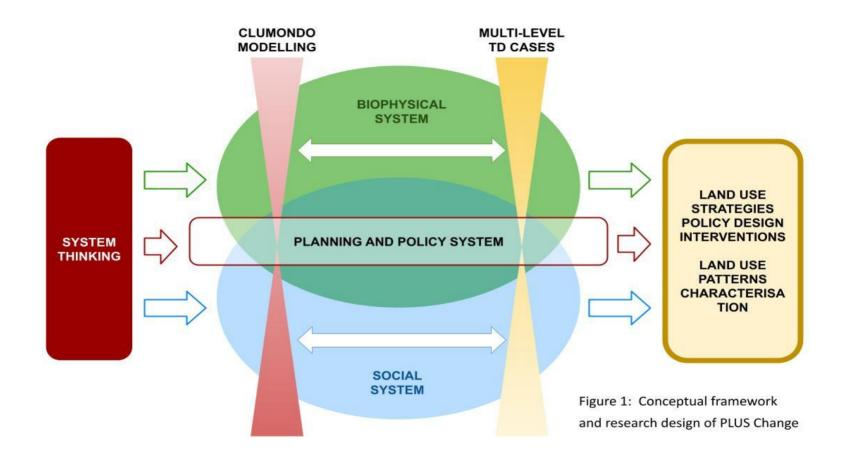
Partner	Торіс					Discipline													
	Biodiversity	Climate	Society	Planning	Systems	Sust. Sci	Economics	Psychology	Sociology	Geography	History	Philosophy	Arts	Geodetics	Political Sci	Ecology	Env. Sci	Modelling	
CZG																			
ISOC																			
KLI																			
CNH																		ldot	
VUA																			
P4A																			
PRPL																			
BSC																			
UL																			
KE																			
CRS																			
SU					<u> </u>														
CPU																			
LEU																		\vdash	
LUC RGK					<u> </u>													\vdash	
EMR																			
WM																			
VLM																			
PE																			
JINAG								-										\vdash	
IDF								-										\vdash	
SCC								<u> </u>										$\vdash \vdash \vdash$	
Sec								L			<u> </u>				<u> </u>	<u> </u>		ш	



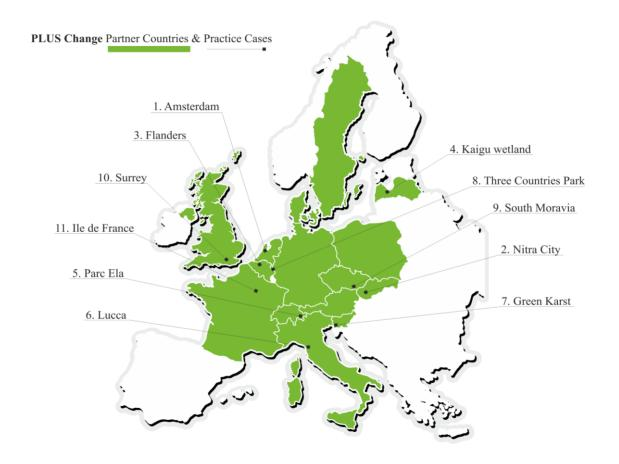
Aims and Objectives

- PLUS Change's aim is to create land use strategies and decision-making processes
 that meet climate, biodiversity and human well-being objectives of sustainability,
 and to develop interventions that leverage political, economic, societal, material
 and cultural contexts to achieve these strategies, by involving actors at multiple
 decision-making levels (individual, planning, policy).
 - What does sustainable land use look like?
 - How do we achieve that by changing decisions at individual, and policy and planning levels?
 - What do land use decision making processes look like to achieve sustainability?



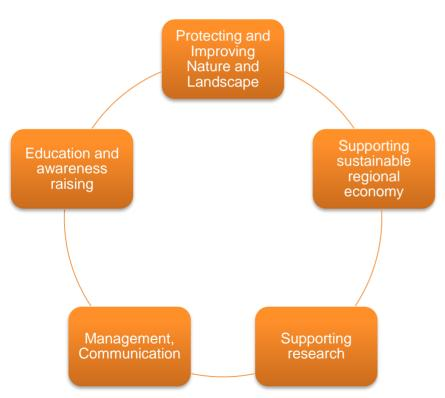


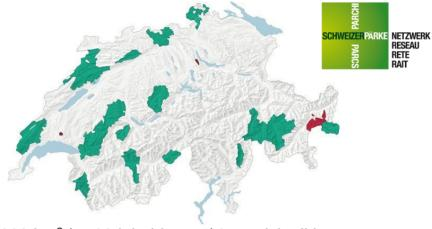




Facts & Figures of Parc Ela

Parc Ela





- 660 km²/5700 inhabitants / 6 municipalities
- Land use

1% settlement area

31% agricultural area (incl. alpine pastures)

~120 farms/4000ha UAA (80% organic); 97% grassland

27% forest area

39% uncultivated area

57% protected areas

80km ski slopes

Organised as Association

Members: 6 municipalities; 550 individuals; honorary board

12 staff (9 FTE) plus freelancers

Ile-de-France Region's key figures



of France's

GDP

12.3 million Inhabitants



1.019 inhabitants per km²

18.3 % of the French population

+ 52 000 additional inhabitants each year



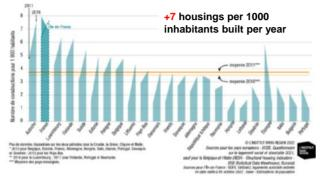


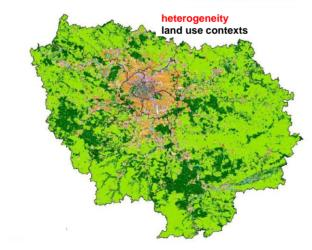
41% of France's researchers

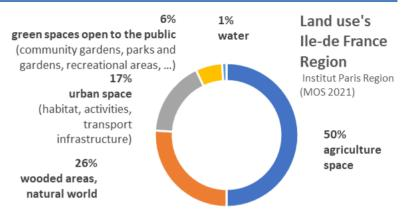



23% of France's workforce







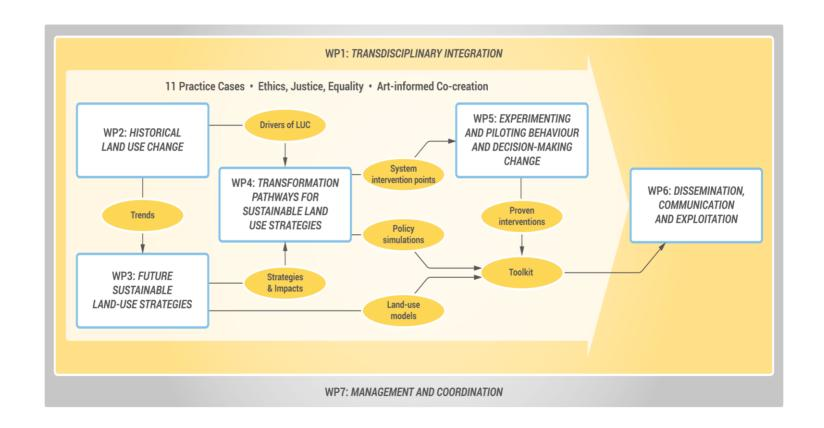




Infographic source: Institut Paris Region









Questions or future discussions

Email: <u>Leventon.j@czechglobe.cz</u>

Twitter: @julialeventon

Department blog: https://sustainablecz.org/



This project has received funding from the European Union's Horizon Europe research and innovation programme under grant agreement No 101081464.