STRATOSYST

HAPS SERVICES FROM STRATOSPHERE

Problem

Today's technologies utilized for telco, Earth observation or navigation have certain limits.

Satellites high latency, limited data capacity, low temporal resolution, Space debris, high CAPEX **Drones** highly limited reach, operation constraints

On-Ground Infrastructure

limited reach, damage-prone, high CAPEX



These limits prevent current technologies to

extend their services on a real global scale and at
the highest possible quality at the same time.

Solution = HAPS(High-Altitude Pseudo satellite)

What is HAPS

HAPS is basically an aircraft flying over specific location at an altitude 18 – 20 km above the ground for weeks - months.

There are 2 main types of HAPS

Lighter than air (Airship or Balloons) or Heavier than air (aircrafts). Companies across the world are working on both types of the platforms

What HAPS solve

HAPS are part of the **infrastructure** that we use every day for **telecommunication**, **weather prediction**, **traffic**, **maps etc**.

Technology like satellites, ground stations or drones can't cover specific large areas (cities or remote areas) for a long period of time (days – months). Satellites are great for global coverage, drones for short missions.

HAPS platforms fill this gap. The platform can be used for 5G data or survelliance missions, can be launched within a day and can operate remotly.

Early adopters of these platforms are mainly telecommunication companies (AT&T, T-mobile), Earth observation companies (Planet, Spire) and governments or agencies (NATO, ESA, NASA).

Specific Use Cases

What HAPS can do



Earth Observation

Live monitoring

HAPS will provide customers
currently using only satellite
pictures with **better spatial and temporal resolution**. The data can
be used by Insurance companies,
marketers, farmers or traffic
monitoring companies.

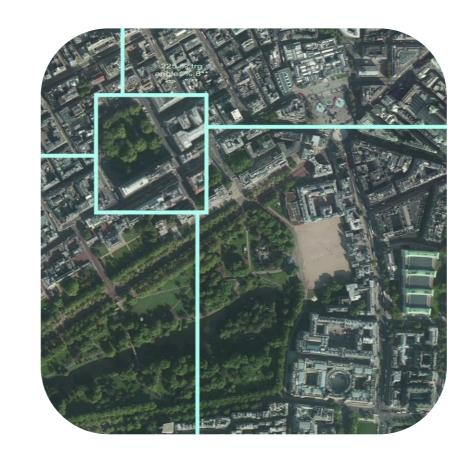


Telecommunication

Digital divide

HAPS will create additional layer of infrastructure to the satellite and ground network that we are using today.


3b people are lacking connectivity and HAPS will help with bringing these areas online



Civil Security

Safety

Natural disasters, illegal
migration, search & rescue
missions or wild fires are just
shortlisted use cases where the
HAPS can help police or fire
brigades to solve the problem faster
and save lives and assets.



Defense

Intelligence

We can see now how important is to have effective intelligence and how stellh target verification on survelliance can help with ddecision making in warfare.



IoT

Smart cities

Autonomous mobility, agriculture or delivery are booming. These activity are highly dependent on stable and fast internet connection that is expensive to build. HAPS can offer these services from the sky.

The Company

Not really a garage company



Project started in 2017

Company established in 2019

HAPS Alliance members



Czech MoD contract – HAPS prototype for ISR (€

4M)

Contracts

European Defense Fund – propulsion system (€ 700K)



Projects

Deloitte study - HAPS for FRONTEX

JARUS - Certification for HAPS

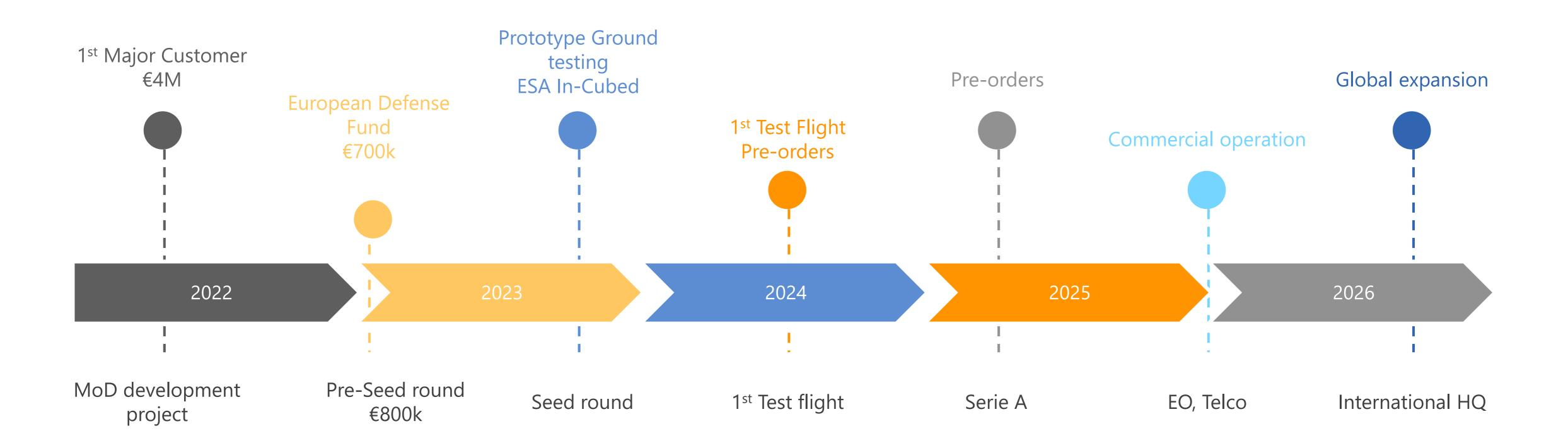
HAPS Alliance



Timeline

Almost there

We work on several projects with strategic customers.



Products

From Testing to payload







Skyrider

Civil HAPS platform

designed for EO, telecommunication and navigation for payloads up to 20 kg and missions up to 6 months.

Stratom

Development project for Czech MoD

HAPS prototype designed for military & security applications (ISTAR). Intended for use by Czech army and NATO allies.

TRL 9 in 2024

Optical payload

Development of multi-purpose optical payload

with interchangeable lenses for resolution up to 7 cm. Designed for stratospheric environment, usable for space & ground applications as well.

TRL 7 in 2025

HAPS Payload





Stratospheric environment is challenging for payload.

Since the EO market for HAPS is growing, we decided to built on space technologies and modify them to optical payload designed specifically to the stratosphere

- Design for stratospheric environment
- Highly reliable camera designed for geo-mapping
- Multiple optics: 150 860 mm
- Market ready in 2024